

Exercise 2 - Location Based Services

Mobile Business II (SS 2016)

Chair of Mobile Business and Multilateral Security Johann Wolfgang Goethe-Universität Frankfurt a. M.





■ Your participation ②

- Maps and their usage
- Mobile Communities and LBS
- Travel services
- Misc



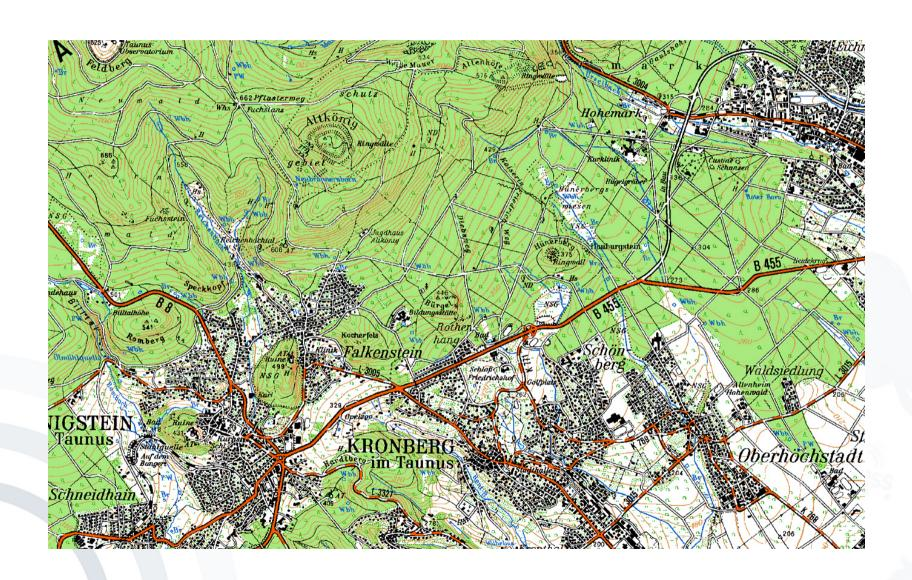


Look at the following maps. Think about the questions:

- •Purpose: What is the purpose the map / what can it be used for?
- •Orientation usefulness: Does this map help you to ride a bicycle from Königstein to Kronberg?
- •Decision support: Will this map help you to evaluate whether a particular street is a nice place to live in?



Map 1:Topological map



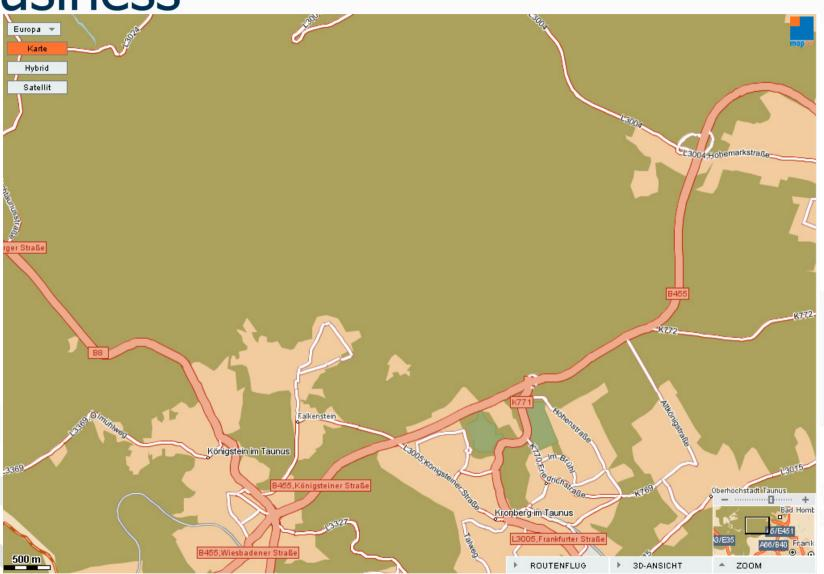


Map 1:Topological map (2)

- What is the purpose this map can be used for?
 - Get an overview of the terrain
 - Height differences
 - Geographical details
 - The area where a certain town is located
- Does this map help you to ride a bicycle from Königstein to Kronberg?
 - Yes, since all the roads are shown.
- Will this map help you to evaluate whether a particular street is a nice place to live in?
 - One can only partly see what in the surrounding area is, but no precise details.

mobile husiness

Map 2: Street-map view





Map 2: Street-map view (2)

- What is the purpose this map can be used for?
 - Car navigation
 - The most important streets and distances are shown.
- Does this map help you to ride a bicycle from Königstein to Kronberg?
 - Only partly. The bigger roads are shown, but smaller connecting ways, which are available on a bike are not.
- Will this map help you to evaluate whether a particular street is a nice place to live in?
 - No, details missing, except for travelling (connecting) roads to the towns



Map 3: Satellite view





Map 3: Satellite view (2)

- What is the purpose this map can be used for?
 - Satellite picture, more precise details about the area can be found.
- Does this map help you to ride a bicycle from Königstein to Kronberg?
 - No, the roads are not shown. The streets can only partly be seen, but in the mountains they are hidden from the trees.
- Will this map help you to evaluate whether a particular street is a nice place to live in?
 - Yes, depending on the possibility to zoom in and out, precise details can be recognized.



Other routing examples

- Biking
 - Bikemap.net for biking
 - Google Maps brings biking directions in certain countries
- Any other examples that you use?

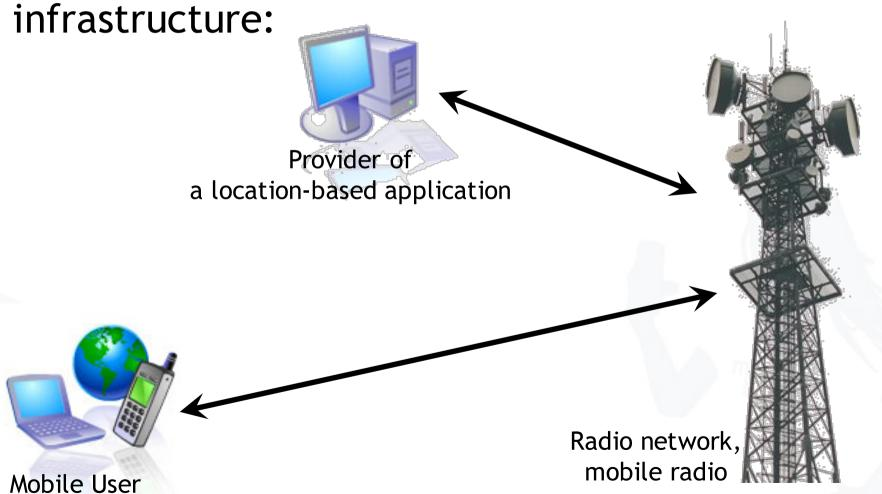


INFRASTRUCTURE FOR LBS



Infrastructure for LBS

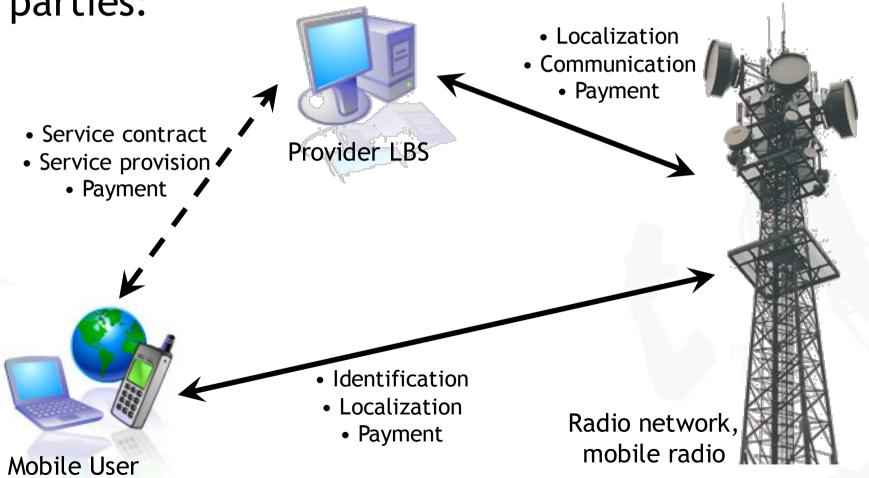
Usually, we speak of variants of the following infrastructure:





Business Relations

LBS require many relationships among involved parties:





If you are planning to provide a LBS,

WHICH FACTORS ARE RELEVANT FOR YOU AS A SERVICE PROVIDER IN ORDER TO CHOOSE A POSITIONING METHOD FOR YOUR SERVICE?



Elements of a Business Model

(1) Value Proposition

- How does the organisation benefit customers and partners?
- What are the advantages of players that are in relationship with the organisation?

(2) Architecture of added value

- How is the manufacturing of the output presented?
 - In which configuration is the output produced?

(3) Revenue Model

- Which revenues will be generated from which sources?
 - What are possible types and forms of revenue?

(1) Product

talle Chair

3 Not



Revenue and Revenue Models

Revenue models						
Subscription	Single transaction	Advertisements	Miscellaneous			

Revenue types						
Direct			Indirect			
Utilisation dependent	Utilisation independent		Via enterprise	Via state		
Single transaction depending on quantity or period of use	One-time	regular	e.g. advertisement, commission			
	e.g. connec- tion fee	e.g. subscrip- tion, (broad- cast) fee		Subsidisation		

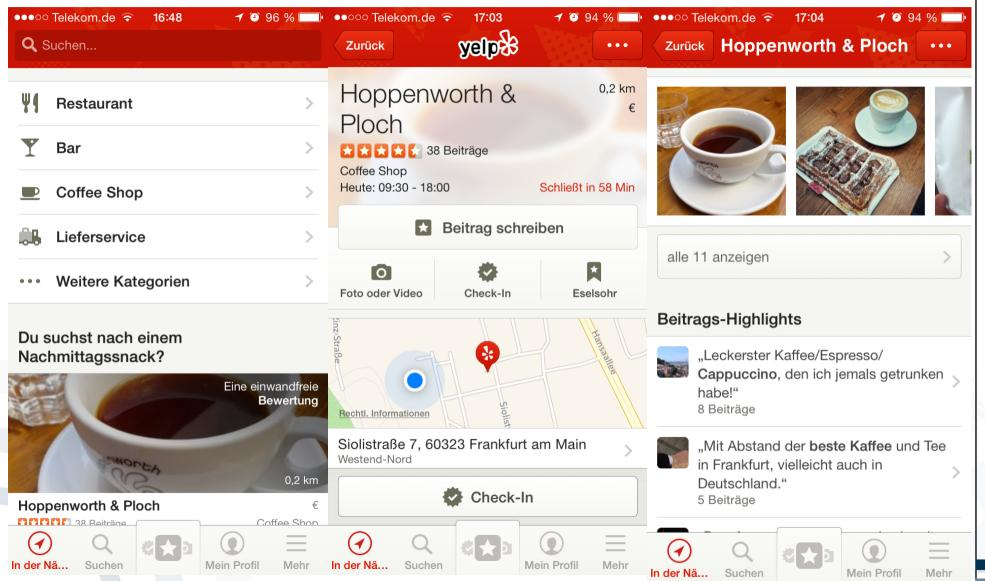


Exercise II: Mobile Community Platforms

- Examples
- Type of services
- Advantages
- Technology requirements for the users



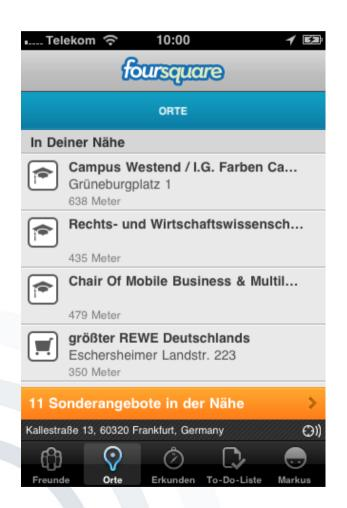
Example 1: yelp

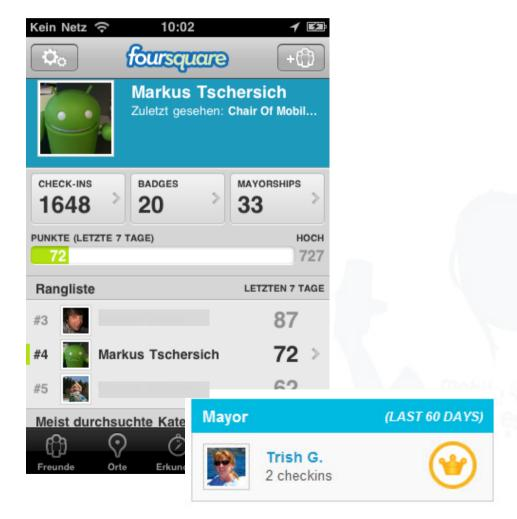






Example 2 - Foursquare - Check-In



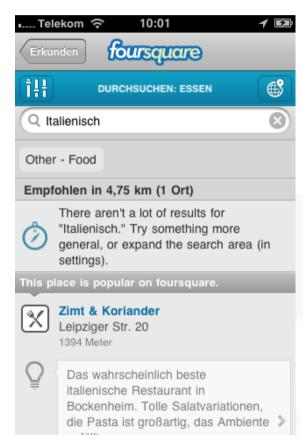




Example 2 - Foursquare Find places arround you










Example 2 - Foursquare Gaming and Honor

General Badges

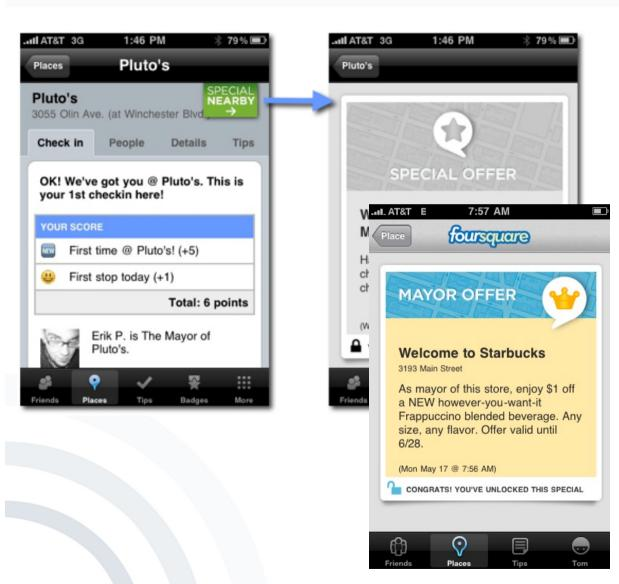


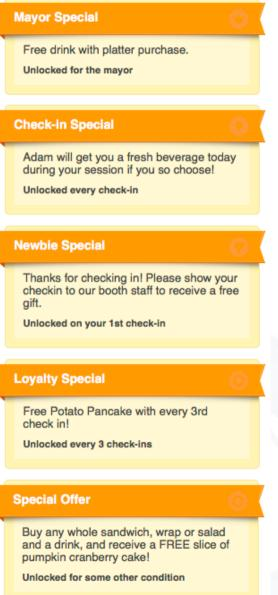
Partner Badges





Example 2 - Foursquare Special Offers



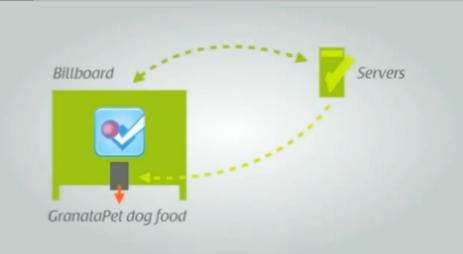




Use Case: GranadaPet - Bridging the Offline and Online World



http://www.mediabistro.com/galley cat/granatapet-uses-foursquarecheckins-to-dispense-free-dogfood b26638





Use Case: GranadaPet Benefit for the Advertiser

- Cheap advertising
- Dog commands the owner
- Showing dog's high appreciation for this dog food
- Getting statistics about the costumers/users
- Viral Marketing through facebook





If you are planning to provide a LBS,

WHICH FACTORS ARE RELEVANT FOR YOU AS A SERVICE PROVIDER IN ORDER TO CHOOSE A POSITIONING METHOD FOR YOUR SERVICE?



Exercise III: Travel applications: Touch&Travel

touch



https://www.youtube.com/watch?v =iF78QdCn_xQ



Exercise III: Travel applications: Touch&Travel (2)

- Additional info:
 - App installation on the phone
 - Support of the telecom operators
- Location can be determined by:
 - Phone
 - Barcode scan at the station
 - Contact-point number input
 - Reading the NFC tag at the station
- Check-in, check-out!
- Pay in the end of the month!

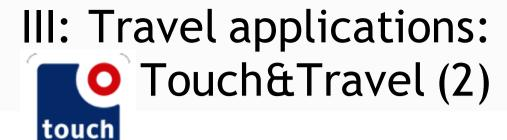




Now:

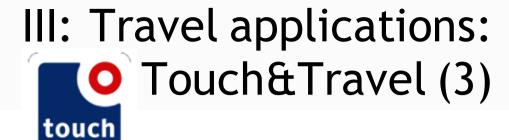
WHICH FACTORS ARE RELEVANT FOR YOU AS A SERVICE PROVIDER IN ORDER TO CHOOSE A POSITIONING METHOD FOR YOUR SERVICE?





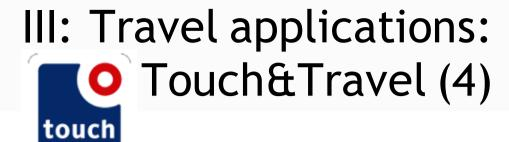
- What are the advantages for the travellers?
- What are the requirements of the travellers?
- What are the advantages for D-Bahn?
- What is the role of the network operators?





- What are the advantages for the travellers?
 - Less stressful travel
 - Ticket on the spot
 - Smarter pricing daily vs. one-way tickets
 - Travel now pay later
 - Electronic receipt of the travel
- What are the requirements for the travellers?
 - Smartphone with location capability and/or camera (QR code)
 - Registration (bank, address)
 - "Certain" mobile operator
 - Mobile data (internet connectivity)





- What are the advantages for DBahn?
 - "Mobile and distributed" terminals
 - Less expenses for maintaining/installing ticket machines

&travel

- Less expenses less personnel
- Potential additional customer data and travel profiles
- For discussion:
 - The role of the network operators
 - Setting up the database of the stations/stops
 - Determining the location of the phone
 - (Any other) parties involved!?



- Other uses:
 - Outdoor activities (jogging)
 - Advertisements
 - Meeting friends (sharing location on Whatsapp, for instance)
- Privacy concerns: who should own the location data?
- Your other ideas, experiences in general.



Now:

WHICH FACTORS ARE RELEVANT FOR YOU AS A SERVICE PROVIDER IN ORDER TO CHOOSE A POSITIONING METHOD FOR YOUR SERVICE?



Let's check an online tool out!

http://www.positioningtechniques.eu/lbs_te
chnique_checker.asp





• Questions, comments: <u>mb2@m-chair.de</u>